

Creative Drivers for Sustainable Living Heritage Landscapes

Creative actions for sustainability: The PALIMPSEST Project

Irene Bianchi *Urban Design Studio* Politecnico di Milano

18th November, 2024









Connects artistic, cultural and creative practices, environmental objectives and quality of space

Promotes projects that intervene to make places "beautiful, sustainable and inclusive"

Supports participatory processes, the inclusion of different actors at multiple levels and the adoption of transdisciplinary approaches



PALIMPSEST - Creative Drivers for Sustainable Living Heritage Landscapes

PALIMPSEST










PALIMPSEST Questions





Land as PALIMPSEST (Corboz, 1983), understood as "a stratified warehouse of objects, signs and their meanings" (Secchi, 1998), which become visible in the **landscape**





What actions and ways of acting can enhance the capacity of territories - and landscapes that become visible in them - to respond to contemporary climate and environmental crises? What role can creativity play in transforming fragile landscapes towards a sustainability horizon? What operational approach can allow architects, designers and artists to work together with scientists, local institutions and communities? How can these alliances contribute to landscape transformation and, at the same time, support creative agents?

What are "landscapes"?



multiple definitions

multiple dimensions

- physical/material
- discursive/perceived
 - lived/experienced

landscapes can prompt inquiry into our "being in the world"





Everything we do affect landscapes (Nuñes, 2023, interview)

Landscapes have a direct relationship with human "acting", which is not only a mere extension of a thinking process but is, perhaps primarily, a way of thinking and reasoning (Sacco, 2023, interview)









through **practices**

= actions – "from ephemeral doings to stable long-term patterns of activity" (Rouse, 2007: 639) – that actively shape the space, affecting its material and intangible components

physical / discursive / lived space







through individual & collective processes of value attribution

physical / discursive / lived space





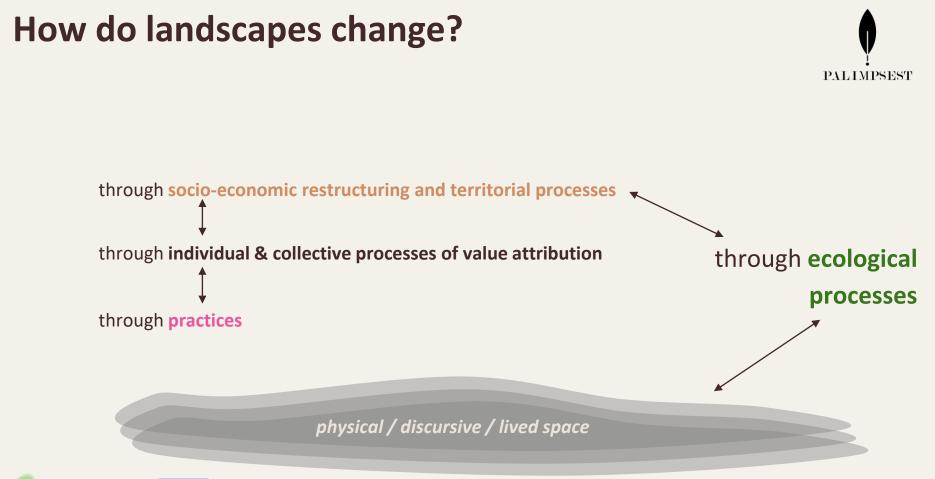


through socio-economic restructuring and territorial processes through individual & collective processes of value attribution through practices

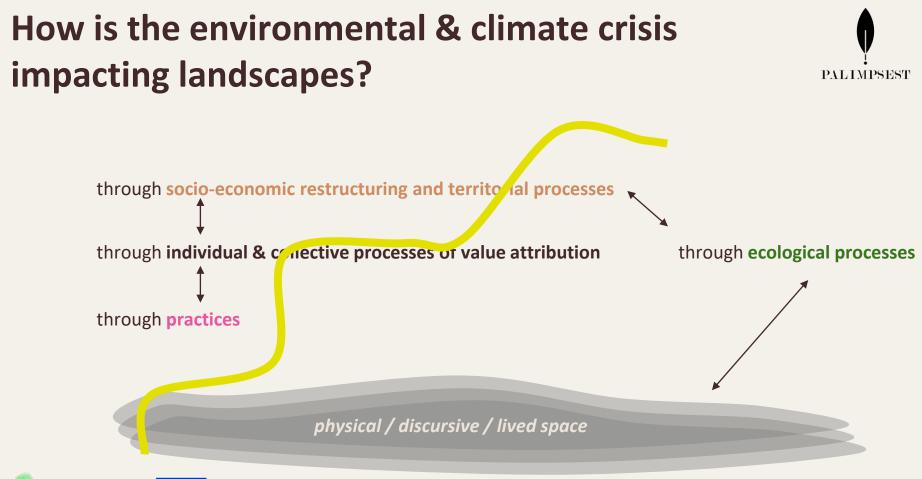
physical / discursive / lived space













How is the environmental & climate crisis impacting landscapes?



...this crisis is systemic and pervade various aspects of human life and actions.

Tangible landscape dimension

- ightarrow production of climatic risks
- ightarrow conflicts over land and resource use
- → trade-offs among scales,
 communities, and sectors with
 conflicting interests (IPCC, 2022).

Intangible dimension

 \rightarrow loosening of intangible relationships within communities and between communities and the territories they inhabit.

- ightarrow loss of heritage value
- \rightarrow loss of "wisdom"





What role for creative actions?



1. Redefining imaginaries and meanings

Provide alternative ways of framing and understanding landscape dynamics,

sustainability challenges and their context-specific implications.

Imagine unexplored possibilities for landscape transformation

Create visible values through interventions in a specific time and space, also contributing to creating new meanings and narratives

Reconnect landscapes with their "living heritage" dimension

Arise **emotions**





What role for creative actions?

2. Creating alliances

Encourage individuals and groups to identify, shape, and adopt shared values

PALIMPSEST

Mediate across different logics and frames

Creating room for unforeseen and "unprovable connections"

Give voice to multiple voices, including non-human and non-living ones.

Support participation by suggesting new ways of expression





What role for creative actions?



3. Transforming practices

Challenge thinking and doing schemes

Drive behavioural change

Experiment with alternative ways of acting and (inter)acting "in" and "with" the landscape

Introduce — creative, aesthetic and symbolic — value into specific productive processes








PALIMPSEST Concept







Climate and environmental crisis as an imperative for change in action and thinking

POLICY LEVEL norms/rules regulations

COLLECTIVE/SOCIAL LEVEL perceptions, attitudes, behaviours, habits

INDIVIDUAL LEVEL

perception, framing of the problem, attitudes and behaviours, ways of knowing, habits





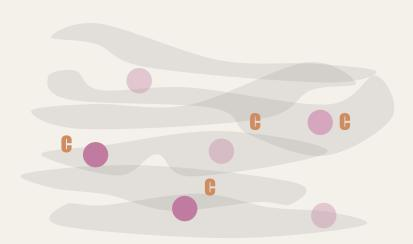
Sustainability as an aspirational horizon not as a "characteristic" of landscapes or of their subsystems, but rather as a guiding horizon necessary to support visioning and experimentation (in line with a mission-oriented approach, see Mazzucato, 2018).

New European Bauhaus beautiful | sustainable | together





Creative actions as drivers of change



What is the value of creative actions in landscape transformations?

How can they integrate with existing practices and encourage new ones?

How can they intersect with other logics that shape transformation of space?

Can they play a role in orienting landscape transformations towards a sustainability horizon?



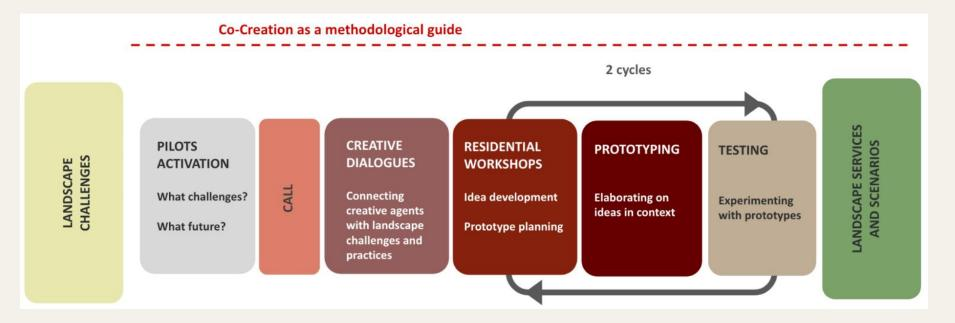


PALIMPSEST Concept in use



The Co-creation process (T1.4)

















PALIMPSEST in Milano



Local Team

ERSAF is a public technical body of the Lombardy Region that provides technical support for agricultural and forestry services, as well as technical support for projects related to strategic territorial planning of river basins, climate change and water resources.

ERSAF is involved, together with RL, in water protection and water use activities and is the scientific-technical coordinator of the **River Contracts**, a powerful tool for strategic planning, governance and management, subscribed and supported by multiple stakeholders (such as municipal authorities, park authorities, management authorities, associations) who have the same ambitious aim of co-creating harmonised actions for the river basin. The Lambro River Contract is one of them.

It is also the leader of a new approach developed with the **ReLambro project**, linked to the rediscovery of the river's ecological nature in the metropolitan area and its relationship with the landscape and social liveability.





IL LAMBRO RESTITUITO **ALLA CITTÀ Oualità delle** acque, reti ecologiche e un grande Il Lambro la retro, pentiferila interna, spazilo Parco Est returnin sequence of lupph fremmental. Le soque del Lombra sfloreno la Cassinez tra Monza se di Norse, le oree Faick, I parchi Lentino Parianini, e Moniule Parte Lantino y Meta e Melegnano Vorramme che il Lembro Milanese diven . Infrastructura ambientole che d ceri delle kritestrutture propriettere intede, come strade e ferrovie, porantisce a vita ell'funzionamento dello dolo met and she in relations all ecosistem. and, obtraverse to energie Millions propertio de orga neturiol, sagsi Mulbil ompi collivati marcati da boschi siegi e TAN'S COMMISSION OF A STATE ADDRESS OF A STATE wronte oclabile a gadenole tenze in facts sul furre e nov di velge le socie the Rossinutson i propri spezi abborda hat i seconde principi di sectoritate), che gestase è picto delle espoe prisere è ne thaloos qualità alle soque del flume. Parlando de buesto visione, citadivi, apor ciscioni e talégoria herreo infradreso un NECOTO OL INVERSI DEL SUBJER LA TELECO là della rete essinglia del Lombro Milere se pollaborando all'Inferno del propetto " " polytoka da EREAT/ Pastone Londontika la portecipicione di Comune di Milano Pariol Media Vallo Landrio, Bath, Politike mos di Milono, Lepentolevia Lamberdite alli contributo di Fandestore Ceripio I take recentlying he company là del farte, deformentiere il corridoci atologica, Haustricare le sponce del riuthe committee of elements of bird/versity a presarivaria in carritraria admittando atravir cancreto atrivo di anti, convun tinta careverar-manto atrivo di anti, cossidiazioni cittadire il progetto processe è si inquesto relle score promoto de Regorie Latioandia reconstante Contratto di Rume Latitiza a contatore ERSAF DAS:U 144

PS F I

PALIMPSEST

RegioneLombardia

ERSAF team:

Dario Kian

ENTE REGIONALE PER I SERVIZI

ALL'AGRICOLTURA E ALLE FORESTE

- Daniela Masotti
- Daniele Drago
- Francesca Squadrelli
- Edoardo Tomaselli

Local Team



KARAKORUM is a cultural and creative enterprise that transforms culture into a strategic element for sustainable development. Artists become protagonists of transition processes and valuable interlocutors for all sectors and areas of value production at a social, environmental, and economic level.

KARAKORUM operates at regional and national levels but chose to take root in Varese, a small town on the Swiss border, where, alongside its work in artistic, immersive and participatory production, it carries out a cultural-based urban regeneration project.

From 2018, it cooperates with the Politecnico di Milano in experimental projects researching creative approaches to the challenge of sustainable local development.

The Karakorum team:

- Stefano Beghi (curator)
- Chiara Boscaro (artistic team member)







Lambro river and the city

The Lambro River is one of Milan's main rivers, flowing on the eastern side of the metropolitan area, **the only one that remains uncovered through its course**.

Known as one of the most polluted rivers in Lombardy, and probably in Italy, after a long history of beauty and opportunity as a **resource for human activities** and industries, it is going through a difficult period in which it seems to be **forgotten by citizens and local authorities**, except when odour or weather phenomena bring it to negative attention.

This river - and its beauty - is given by its numerous bends, a sinuous movement that still today emphasises its flow, giving rise to an uninterrupted series of industrial settlements, villages and agricultural settlements.

Practices around the river, however, have profoundly changed it and altered the landscape through which it flows.








Lambro river and the east periphery

Est of Milan is one of the most compromised areas of the Metropolitan city: environmental issues coexist due to the presence of technological systems, demolitions, landfills, road infrastructures abandoned industrial settlements, free areas to be redeveloped

but also **full of history,** with its former steel furnaces, prestigious villas, and the agricultural areas around Cascina Gobba and Rubattino, including ancient farmhouses, from San Gregorio to Biblioteca.












The history of an area and landscape around the river has been gradually changed by the relationship between man and water, first with the river as a water resource, for navigation and fishing, then with agriculture near the city, with the era of industries and settlements and working-class tensions, and finally when the river was no longer needed, with the abandonment and degradation of its territory and those who live there.









Lambro river and its waters

"We didn't imagine that one day -and one day was overnightit might disappear because it was too beautiful, too perfect."

"...that big foam on the river, like magic, even iridescent, it was a new, curious, sometimes colourful thing."

look at this video to get a clue...!

https://www.youtube.com/watch?v=CHukYIUi0n0









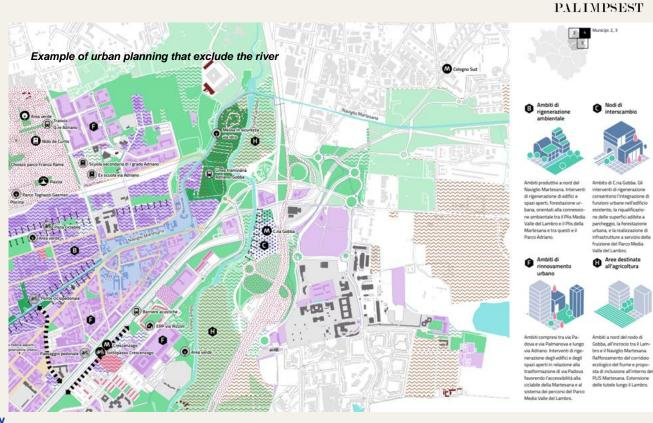




Landscape planning

Institutional behaviour towards new redevelopment and urban plans often forgets to include the river in the planning itself.

The river is in the plans but not in the policies, the river's territory is only made up of its constituent elements but has no leading role.







Agricultural practices



In the river area, there are still some scattered agricultural practices, such as spontaneous (unauthorized) urban gardens.



Hut of an unauthorized vegetable gardens

Flood of the river affecting unauthorized vegetable gardens



Practices of river fruition





Paths and biking



New European Bauhaus



Event Pedalambro

Tension - social marginality





Unauthorized shelter



Hut of an unauthorized vegetable gardens







The challenge



Re-creating a river centrality



How to reconnect the Lambro River with the city? How to restore its role in the production of sustainable landscapes? And how this reconnection can drive the relation of the Milanese with its waters?

In Milan there is **no imaginary landscape linked to the river**: Rome has the Tevere, Florence the Arno, Paris the Seine, Milan has three rivers, two hidden and the only one Lambro present is neglected...

Expansions, retractions, and interactions between the Milanese waters and the Lambro River landscape: remade and rediscover it?





... reconnecting with the invisible

The Lambro River is often invisible, a space of marginality: suburbs, stories of abandonment, pollution, environmental waste and people on the margins - who inhabit it (Roma, homeless, etc.) between the visible and the invisible, how can the river become visible again?

The river is there when it annoys, stinks, and overflows....

What is the boundary between city and periphery, urban, suburban and natural, accepted, not accepted and on the margins? How can the quality of the Lambro River and its surroundings be improved from a perspective of social inclusion and environmental awareness? What practices can make invisible waters and people visible again?

Historically, the Lambro has collected the invisible, the working class, those who carried with them a dream of change and protest (e.g. hippie festival 'naked king'), then the neglected, the drug addicts and then the invisible such as the Roma and the homeless.











The concept



gethan&myles&palimpsest acqua lambro



The impossible idea



Taking this maligned and mistreated river and **transforming it into a source of purity and pride**, of hope and life, simply by **making its water drinkable**. The first step in enacting this transformation is **through changing the way people see and think about the river**.

> *"In nature, nothing exists alone" Rachel Carson*

The heart, worth and joy of art come from its power to connect and **communicate emotions, images, ideas**... To instigate a profound and lasting change in how the public and local government interact with the river we need to **communicate this impossible idea**.







Acqua Lambro mineral water is an idea, not a product

Acqua Lambro water purification DIY device will be constructed from elements salvaged along the route of the river (both waste items including tins, plastic water containers and discarded construction materials, but also sand, rocks and charcoal made from salvaged wood).

In this event the water should become drinkable, however, it is important to stress, **that drinkable water is not essential for the success of the project**.

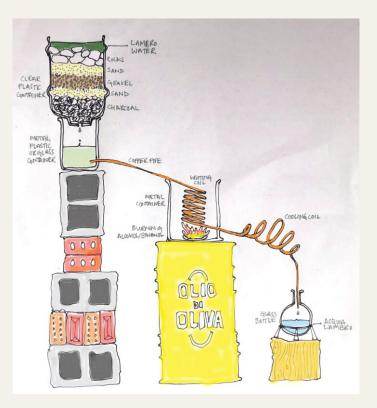
With the partners' help we would analyse the resulting clear water and indicate to the public via a mineral-water-style label what contaminants have been removed - and what remains.

The illusion of purity is just as interesting as purity itself.









bottles







in popularly imagery plastic bottle in water is a **symbol of pollution** while a plastic bottle full of water is a **symbol of cleanliness**

production of limited edition of glass bottles, marked acqua lambro







The Residential Workshop



"New" agricultural settlement



Cascina Biblioteca's old agricultural settlement since the Roman age remains during the ages in the landscape has a **renewed role**, together social and agricultural.

It combines agricultural practices with education, social inclusion, land management and hospitality, and could be an example for the other farmsteads in this area.

The main goal of the farmers there is to involve people with difficulties/fragile, and to create points of aggregation The river remains the "great father" of Cascina Biblioteca coop. although is invisible there. Agriculture here covers also a social role











Rooting

The residential workshop was primarily dedicated to creating an awareness of the perception of the challenges by trying to enter into the vision of the local ecosystem.

What we planned was to drop the 'general' challenges and delve into them for this specific area, also through the eyes of those who have been active, familiar with and working on the challenge issues for some time.

This was possible thanks to numerous **site visits, meetings with many players in the area** and moments such as the **rooting spritz** where there were informal exchanges to share points of view.













Rooting

The residential workshop was primarily dedicated to creating an awareness of the perception of the challenges by trying to enter into the vision of the local ecosystem.

What we planned was to drop the 'general' challenges and delve into them for this specific area, also through the eyes of those who have been active, familiar with and working on the challenge issues for some time.

This was possible thanks to numerous **site visits, meetings with many players in the area** and moments such as the **rooting spritz** where there were informal exchanges to share points of view.









Residential Workshop / Outcomes

Co-creation in act

Then developed into the project through **flooding coffees** and many moments **to share the scientific approach** of PALIMPSEST research.

During these parts of the week, a very important **co-creation** between the artists and the consortium was activated, also with the s**upport of highly qualified technicians** who provided elements for the prototyping phase but above all generated fundamental questions.

On one hand, it allowed the creative agents to understand the semantic and technical structuring of the palimpsest approach and stimulated them to consider this methodology in the creative process, changing the approach from active involvement step by step to a co-creation that can activate the local ecosystem in the long term, leaving a legacy related to the transformation of approaches to the river.











PALIMPSEST

Understanding practices and landscapes

On the other hand, the creative agents asked the PALIMPSEST partners to **step out of the constant programmed scientific rigour** by **directly and physically experiencing creative opportunities** that gradually arose - in an unplanned manner - precisely thanks to the inspirational and creative power of the artists.



New European Bauhaus



Evolution of the concept

Moving from visible/invisible to possible/impossible through the discovery of places and things (water that cannot be seen, animals in Milan, the snake that passes and disappears, ...).

Concept of **care**, we take care of the river but the river also does something for us.

The transition from one machine to purify the water to several machines, in a path of community activation, fair of the impossible, machine standing out in the landscape as a landmark.







Understanding of the ecosystem



The importance of recognising and **sharing values:** what is beautiful? How do we consider a river beautiful?

Drinkable water, but do we need it? Clean for whom? For what?

Questioning ideas and sharing a vision: what is useful to create a legacy? to activate communities?

Identify **key actors** to include in the next work

Farmsteads and abbeys are a concluding part of the previous process, abandonment of the challenge point 3.









Towards prototyping



Starting prototyping



Considering the **artistic and metaphorical** content of the proposal

- value system to be defined and shared, learn by doing
- intrigue the local ecosystem to act differently 'outside the box
- disruptive idea impact

considering the aspects of **the creation**

- very articulate proposal, to be maintained or reduced in favour of greater care?
- location must be in Milan
- involvement of the local ecosystem of the production of the parts of the work (machine/campaign/bottle)





Practices



Practices should be about 'changing the matrix of perception of perfection'.

The practice is conceptual, the change of how we perceive the river, of the relationship with the river, of caring for the river, which is not just cleaning it, putting it in order, straightening it, but grasping the beauty of its imperfection, respecting it by recognising its vehemence where it manifests, accepting it by acknowledging our responsibilities where it 'stinks' and is unpleasant, freeing it where possible from anthropic constraints to give it the right space.









What materials are in the river?

creation with materials from the river and its territory (in or demolition)

water, wood waste, collection of materials from the river **concrete** and **metaphorical** related to the practice of cleaning the river.







About common **narratives** What stories are on the river? How do we decide to act?

dimension of fun

What **choice** do we make for the narrative style that can **activate change**? Trolley of joy? The basket of crying children?

What do the local ecosystem and palimpsest propose as a **value system** in which to recognise oneself? Life connected to the collected waste in concrete







What should this **machine** do **to change the situation** in some way? do clean water?

machine to build from creative agents or activate the community to build the machines? or both?

machine to move along the river? exposition of machines?

be realistic with the project flow







glass bottle like those abandoned

to act on the collection of waste around the river

to represent the 'water bottle - from waste to element of purity'

with a local glassmaker as an artistic limited production







To build the inspiration to get involved towards the river - hands-on the river -

What impression of the landscape through the water? and what remains?

Dimension of caring

materials in the river not waste but object related with stories, the river take care of that stories





Do you want to help us?







Welcome to the PALIMPSEST project! To build a story, first you need an object, something that has been abandoned near the Lambro river, forgotten, without function or owner. When you find one, stop and share your location (it is important to know where a story starts!).

Benvenuto nel progetto PALIMPSEST! Per costruire una storia, per prima cosa, serve un oggetto, qualcosa che è stato abbandonato nei pressi del fiume Lambro, dimenticato, senza più funzione né padrone. Quando ne trovi uno,

😑 🙂 Message 🛛 🔀 🖉 🔘

Share Location

Good! Now send a photo of the object. Make sure it all fits in the frame and place a measuring scale (such as a ruler, foot, pen, etc.) to understand its dimensions. Bene! Ora invia una foto dell'oggetto. Assicurati che rientri tutto nell'inquadratura e posiziona una scala di misura (come un righello, un piede,

bot

4

PALIMPSEST project [≪]

una penna, ecc) per comprendere le sue dimensioni. 09:34









https://t.me/geodeliberation_bot